



REGIONAL AERIAL

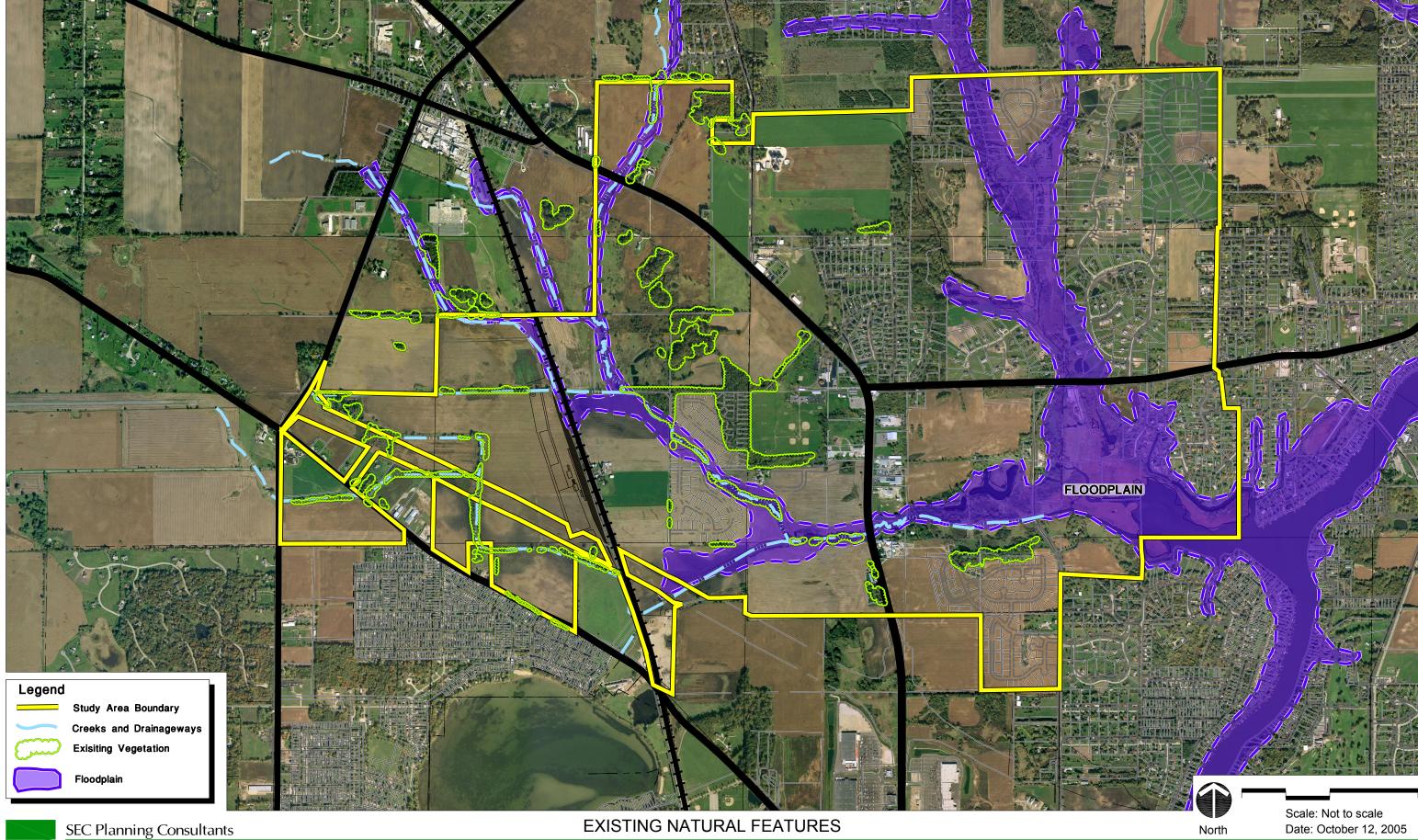
RT. 31 PLANNING AREA

JOHNSBURG, ILLINOIS

SHEET FILE: Z:\2005 Jobs\050332-JOHN\Cadfiles\Aerials\regional aerial.dwg

Date: October 12, 2005

Base mapping compiled from best available information. All map data should be considered as preliminary, in need of verification, and subject to change. This land plan is conceptual in nature and does not represent any regulatory approval. Plan is subject to change.



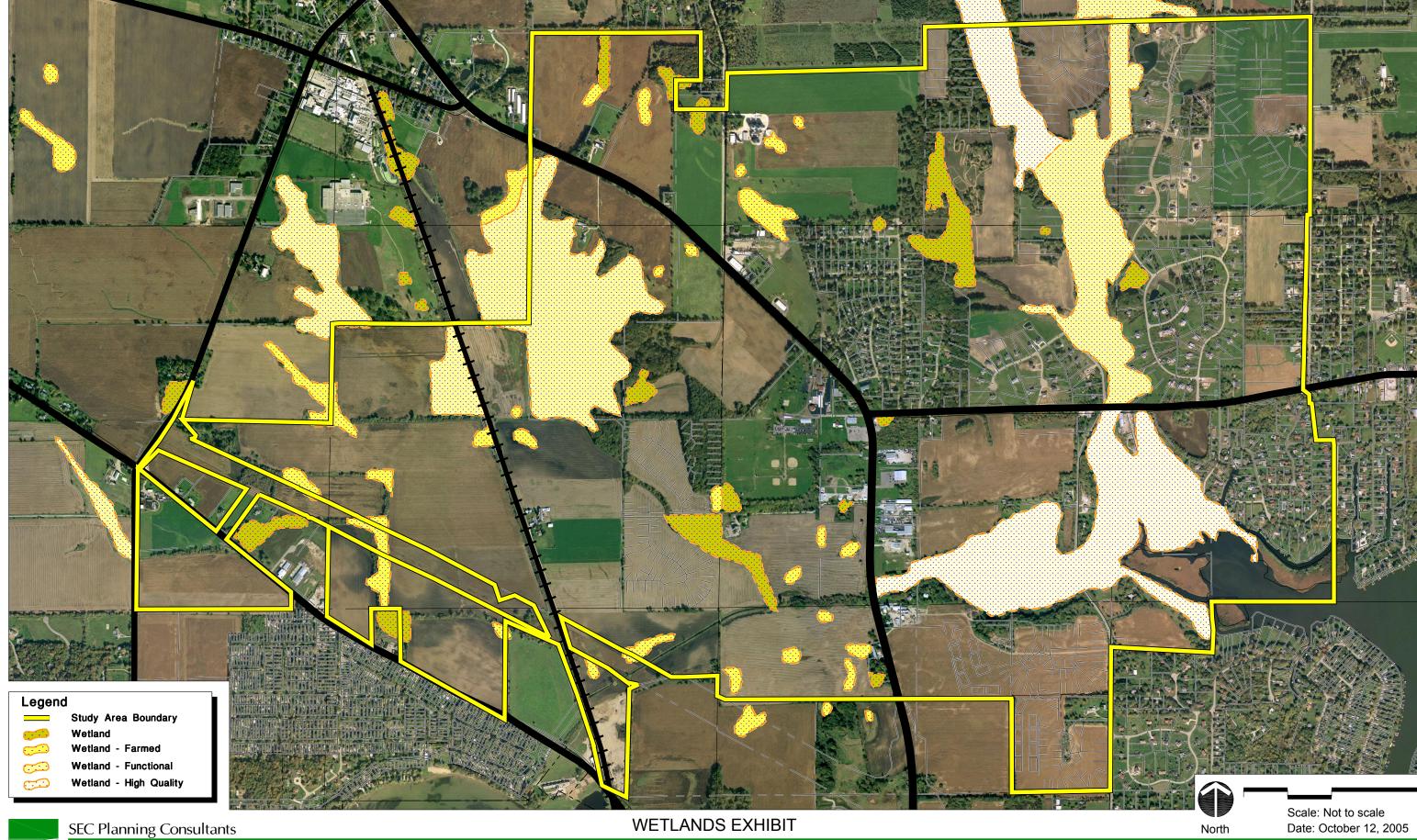


Planning • Landscape Architecture • Community Branding

RT. 31 PLANNING AREA JOHNSBURG, ILLINOIS

SHEET FILE: Z:\2005 Jobs\050332-JOHN\Cadfiles\Site Analysis\existing natural features.dwg

Base mapping compiled from best available information. All map data should be considered as preliminary, in need of verification, and subject to change. This land plan is conceptual in nature and does not represent any regulatory approval. Plan is subject to change.





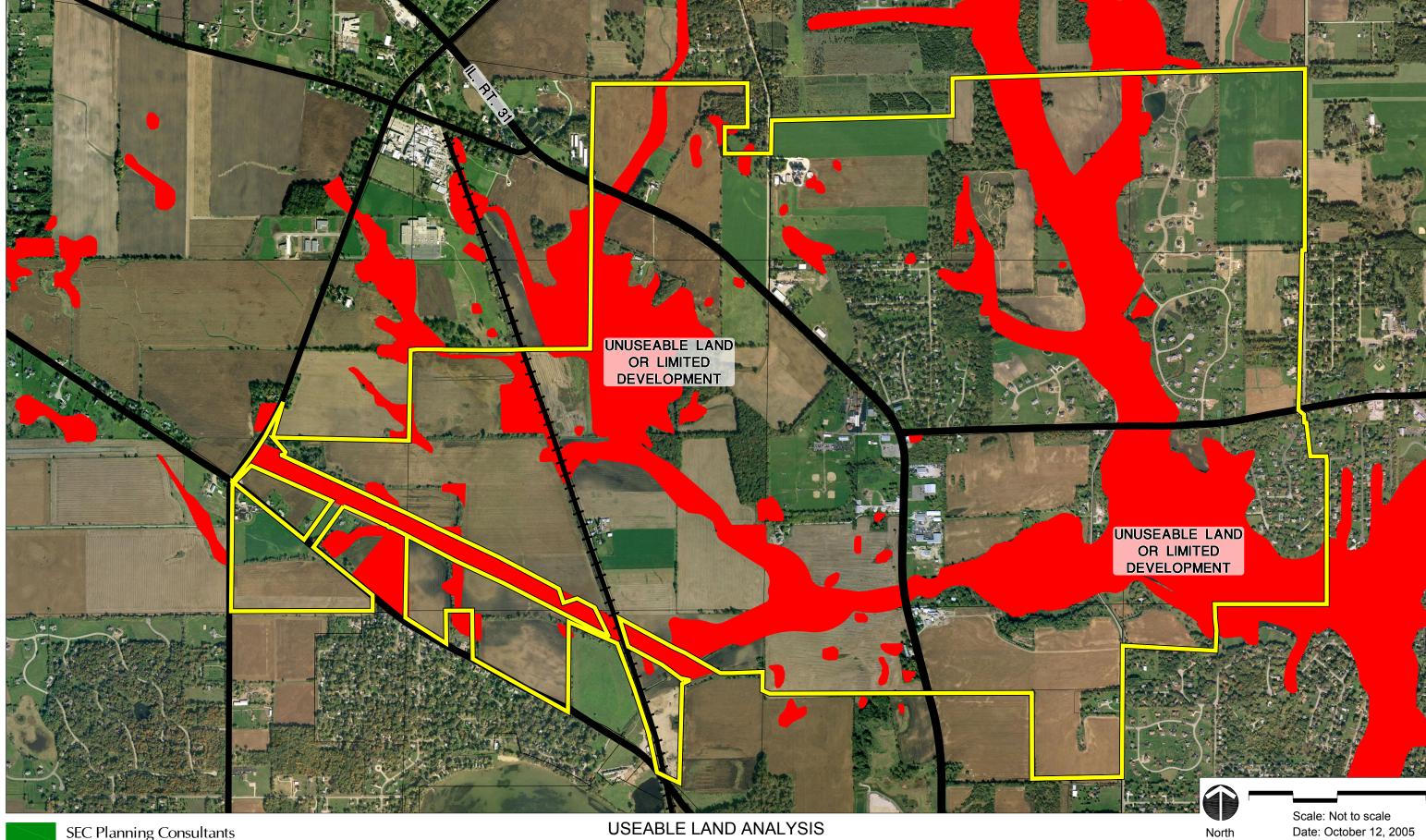
Planning • Landscape Architecture • Community Branding

TEXAS • ILLINOIS t 630.553.1700 • f 630.553.7646 www.secplanning.com • info@secplanning.com

SHEET FILE: Z:\2005 Jobs\050332-JOHN\Cadfiles\Site Analysis\wetlands exhibit.dwg

Base mapping compiled from best available information. All map data should be considered as preliminary, in need of verification, and subject to change. This land plan is conceptual in nature and does not represent any regulatory approval. Plan is subject to change.

JOHNSBURG, ILLINOIS





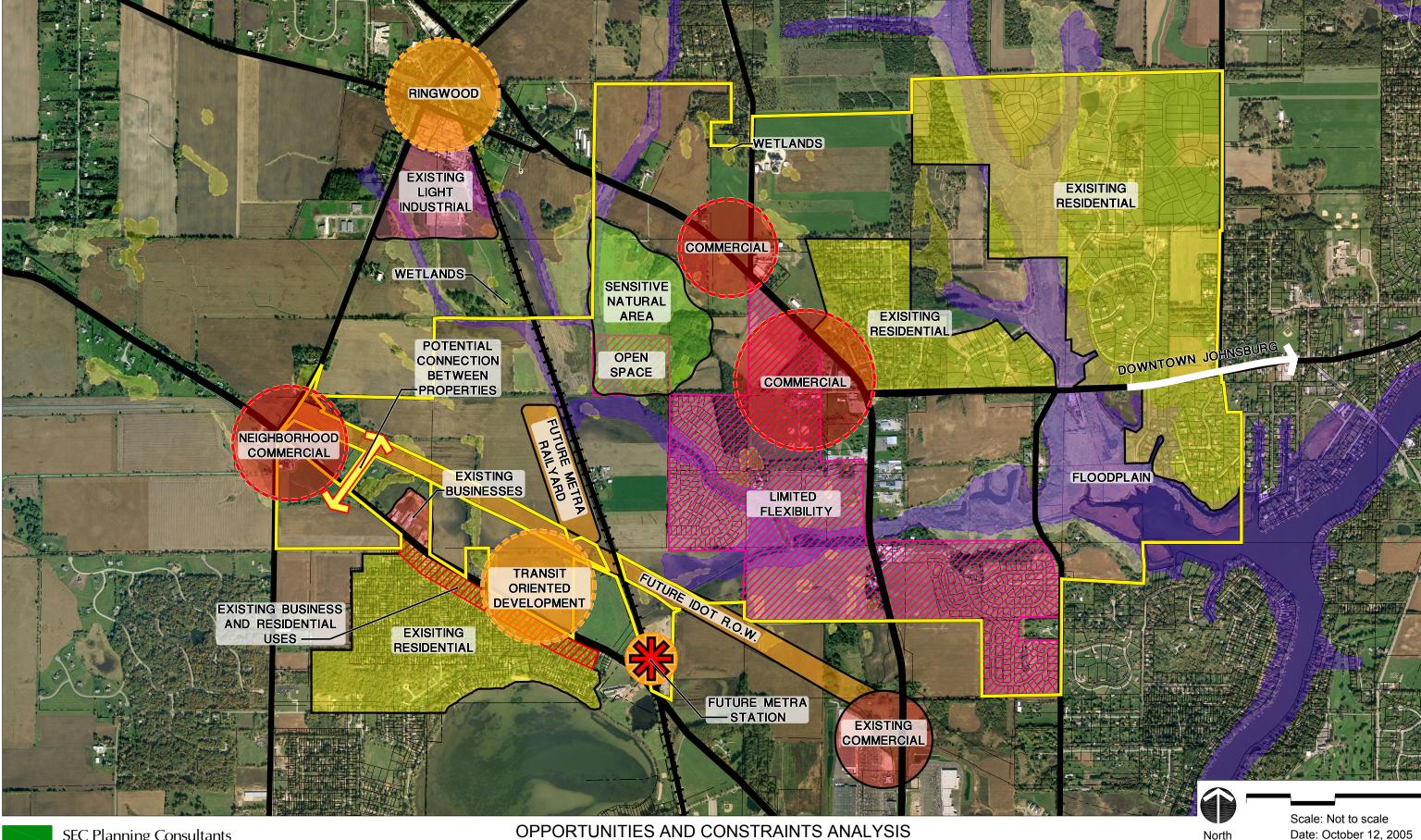
Planning • Landscape Architecture • Community Branding

TEXAS • ILLINOIS t 630.553.1700 • f 630.553.7646 www.secplanning.com • info@secplann

RT. 31 PLANNING AREA JOHNSBURG, ILLINOIS

Base mapping compiled from best available information. All map data should be considered as preliminary, in need of verification, and subject to change. This land plan is conceptual in nature and does not represent any regulatory approval. Plan is subject to change.

SHEET FILE: Z:\2005 Jobs\050332-JOHN\Cadfiles\Site Analysis\useable - unuseable.dwg





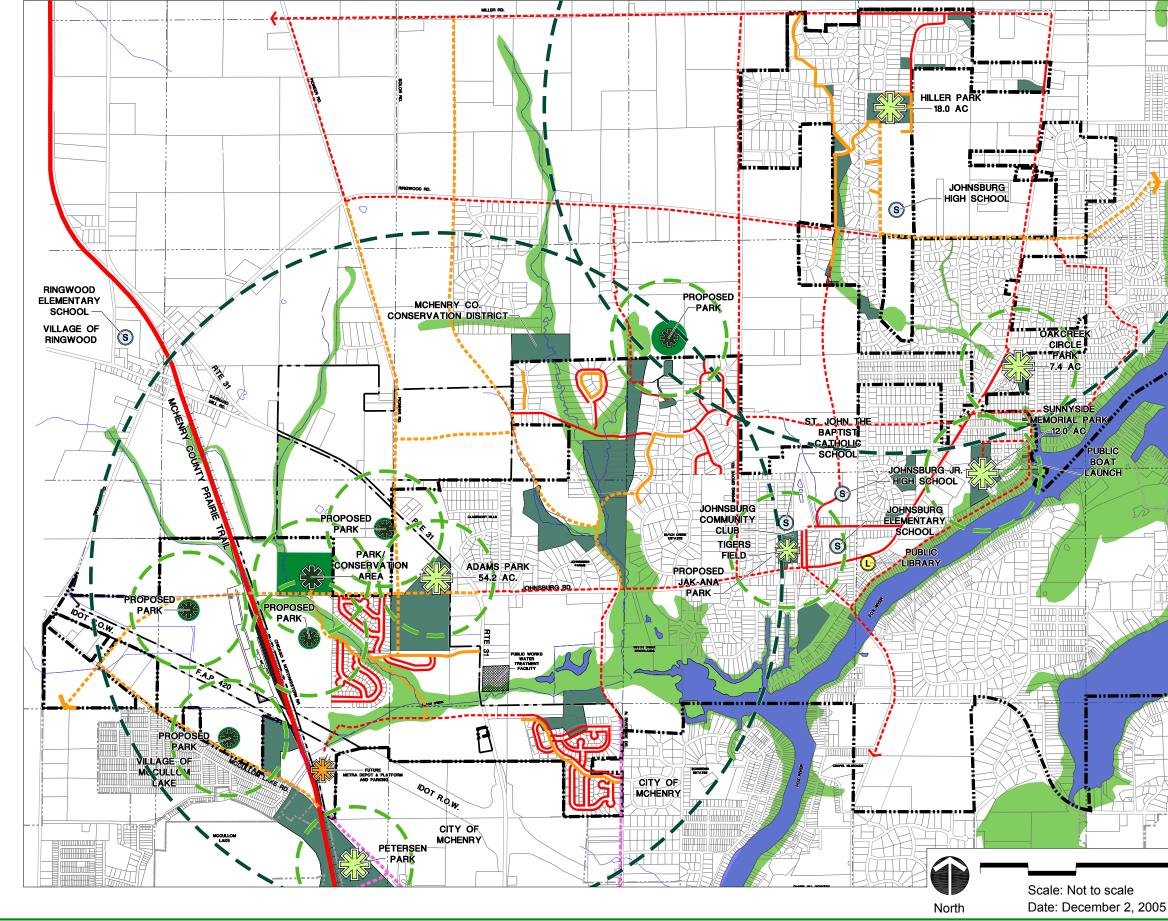
SEC Planning Consultants Planning • Landscape Architecture • Community Branding

TEXAS • ILLINOIS t 630.553.1700 • f 630.553.7646 www.seqplanning.com • info@seqplan

VILLAGE OF JOHNSBURG PARKS AND OPEN SPACE PLAN JOHNSBURG, ILLINOIS

LEGEND

- Existing Parks
- Proposed Parks
- Open Space / Greenway
- McHenry County Prairie Trail
- Exisiting Bike Path
- --- Proposed Bike Path
- Existing Sidewalk
- --- Proposed Sidewalk
- --- Proposed City of McHenry Path
- 1/4 Mile Walking Distance
- 1 1/2 Mile Walking Distance
- S Existing School
- L Existing Library
- Johnsburg Municipal Boundary
- Study Area Boundary





SHEET FILE: Z:\2005 Jobs\Job #\Cadfiles\drawing name.dwg

VILLAGE OF JOHNSBURG PARK CLASSIFICATIONS JOHNSBURG, ILLINOIS





POCKET PARKS

.75 - 1, ACRE LOCATED WITHIN 1/4 MILE WALKING DISTANCE OF ALL **NEW HOMES**



NEIGHBORHOOD PARKS

5 - 10 ACRES. LOCATED WITHIN 1/2 MILE WALKING DISTANCE OF ALL **NEW HOMES**



25+ ACRES, WITH 3 MILE SERVICE

RADIUS





LOCATED WITHIN TOWN CENTER AS A CENTRAL FOCUS AND GATHERING **PLACE**







TEXAS • ILLINOIS t 630.553.1700 • f 630.553.7646 www.secplanning.com • info@secplar

TOWN CENTER CONCEPT

VILLAGE OF JOHNSBURG

JOHNSBURG, ILLINOIS

Base mapping compiled from best available information. All map data should be considered as preliminary, in need of verification, and subject to change. This land plan is conceptual in nature and does not represent any regulatory approval. Plan is subject to change.

VILLAGE OF JOHNSBURG GATEWAY OVERLAY STUDY

JOHNSBURG, ILLINOIS

	\mathbf{I}
1 - (1	
1 1 (71 1	u ı,

LEGEND		
Land Use	Acres	Percent
Town Center	107.27	4.3
Commercial	263.91	10.5
Transit Oriented Development	123.19	4.9
Business Park	17.18	0.7
Multi-Family Residential	245.78	9.8
Single Family Residential	806.15	32.1
Single Family Estate	844.85	33.7
Park	91.92	3.9
Open Space	-	-
Johnsburg Municipal Boundary	-	-
 Study Area Boundary 	-	-

TOTAL STUDY AREA 2506.22 ac. 100.0

THOUROUGHFARE SYSTEM

Gateway Overlay

Johnsburg Gateway

Existing Arterial

Existing Primary Collector

■■ Proposed Primary Collector

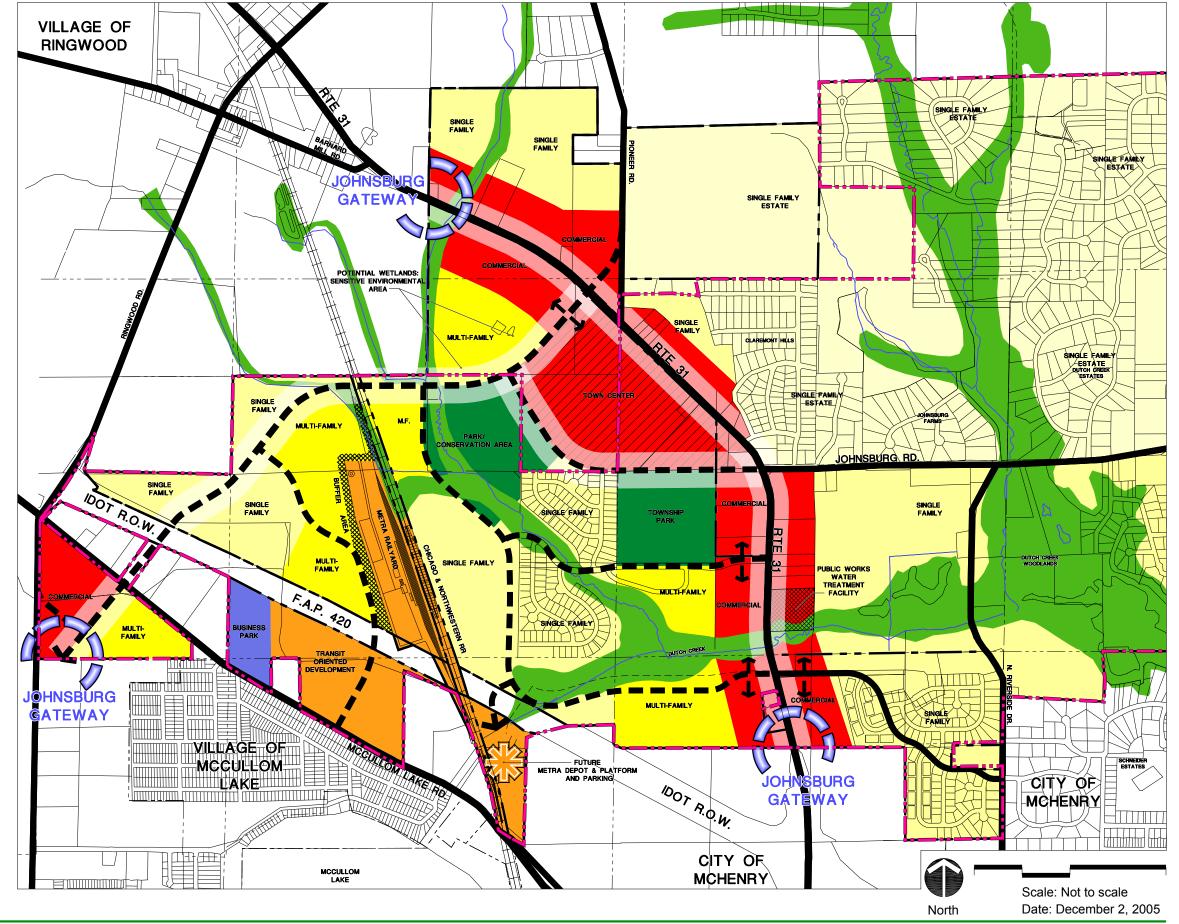
■■ Proposed Secondary Collector

HH Railroad









SHEET FILE: Z:\2005 Jobs\Job #\Cadfiles\drawing name.dwg

Base mapping compiled from best available information. All map data should be considered as preliminary, in need of verification, and subject to change. This land plan is conceptual in nature and does not represent any regulatory approval. Plan is subject to change.

