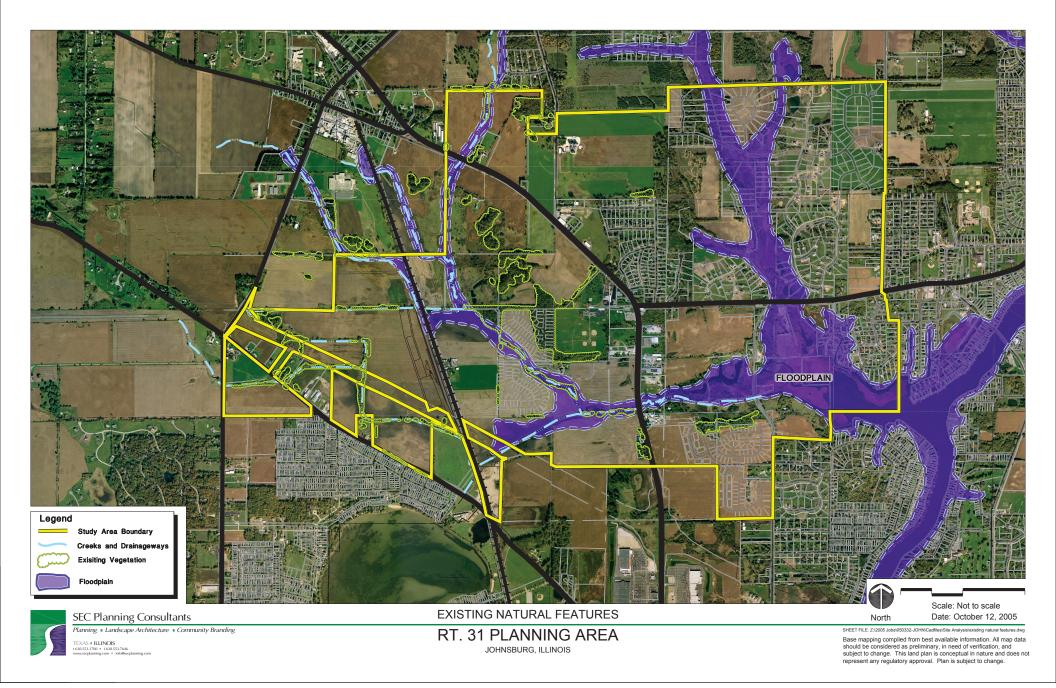
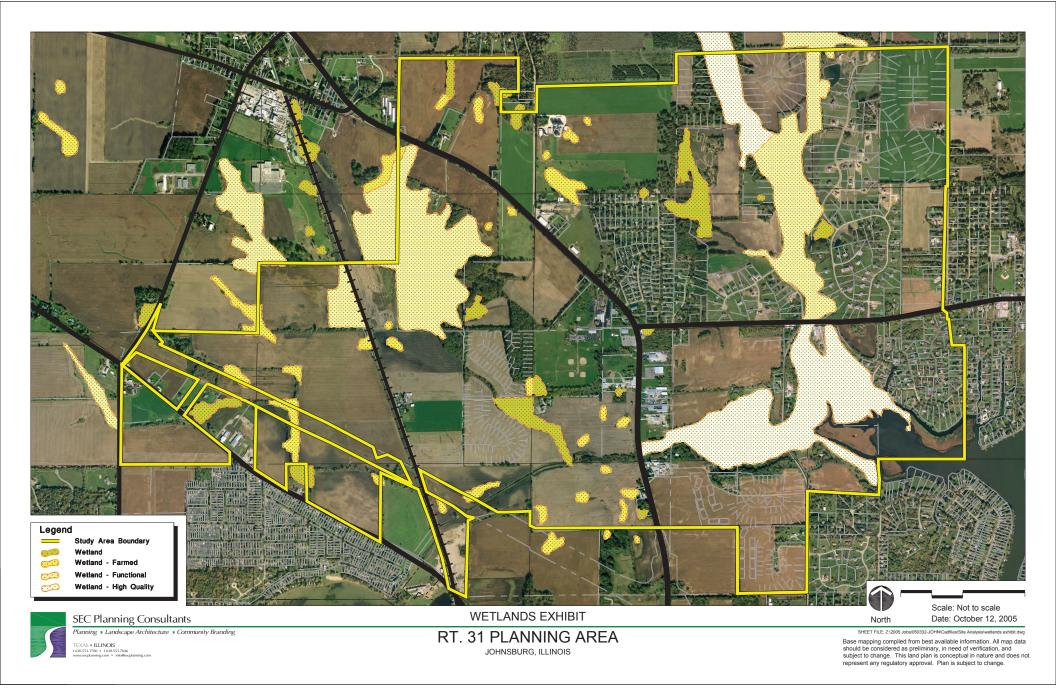


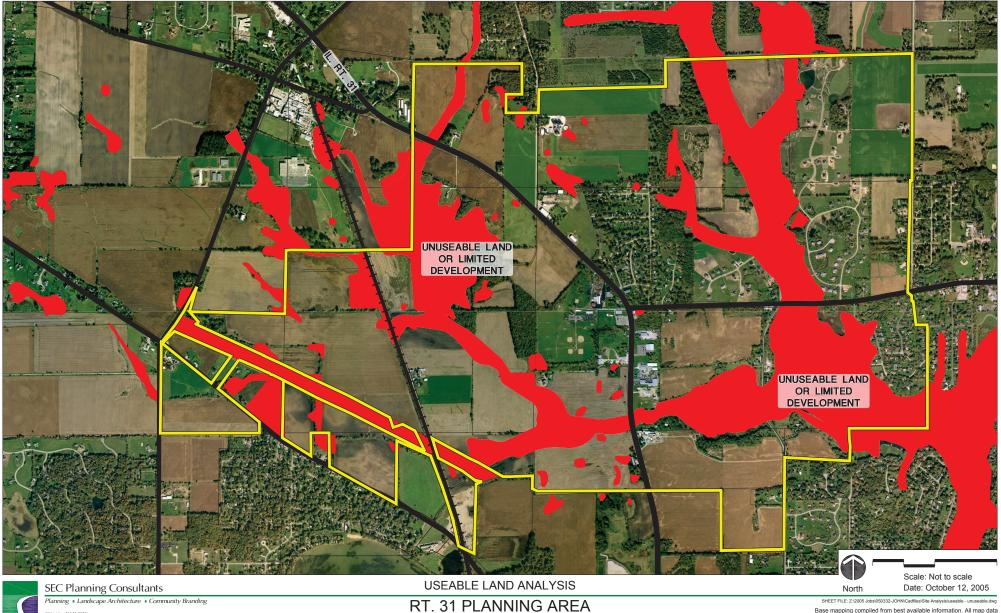
TEXAS ILLINOIS

JOHNSBURG, ILLINOIS

Base mapping compiled from best available information. All map data should be considered as preliminary, in need of verification, and subject to change. This land plan is conceptual in nature and does not represent any regulatory approval. Plan is subject to change.



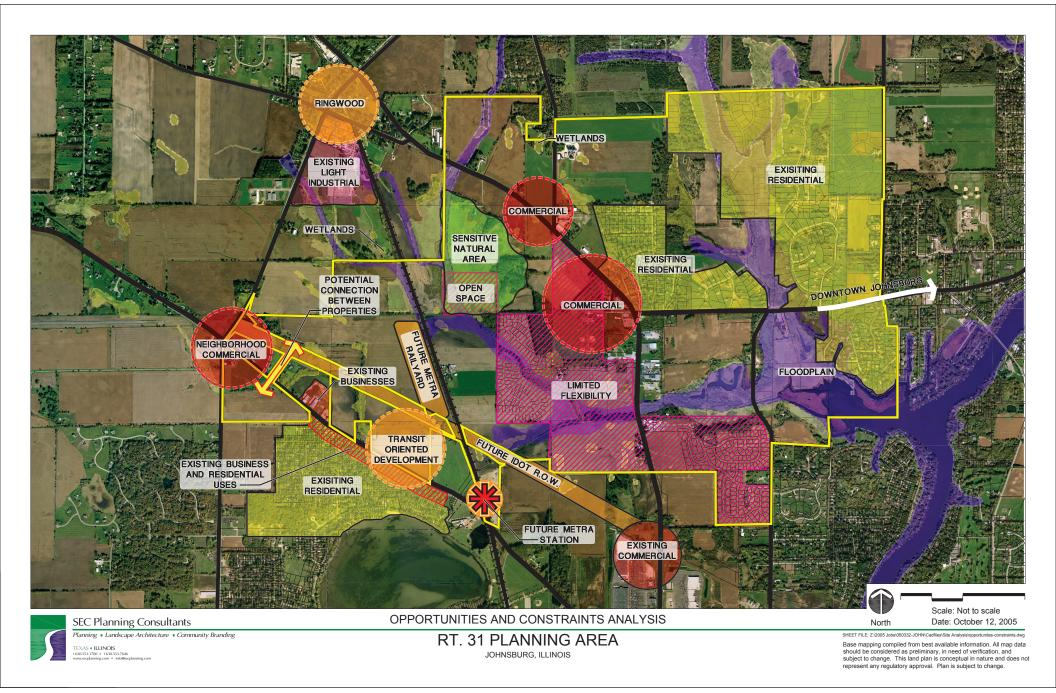




TEXAS • ILLINOIS 1 630.553.1700 • 1 630.55

JOHNSBURG, ILLINOIS

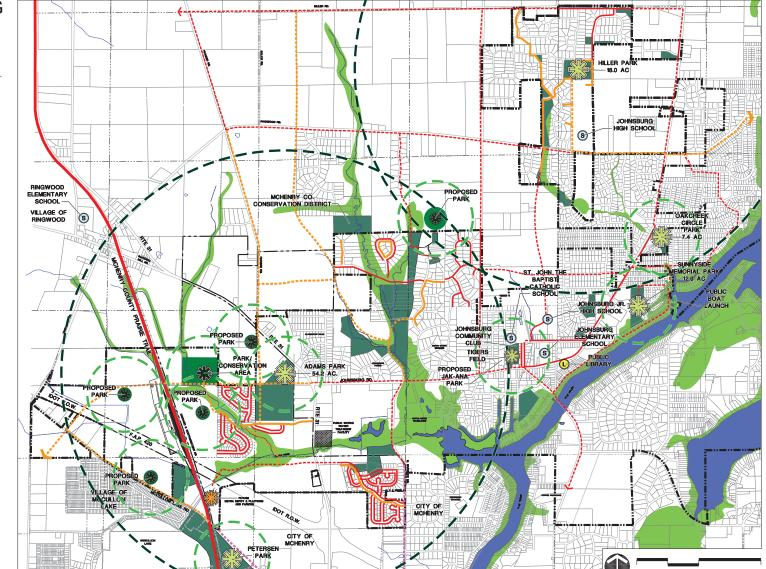
Base mapping compiled from best available information. All map data should be considered as preliminary, in need of verification, and subject to change. This land plan is conceptual in nature and does not represent any regulatory approval. Plan is subject to change.



VILLAGE OF JOHNSBURG PARKS AND OPEN SPACE PLAN JOHNSBURG, ILLINOIS

LEGEND

- Existing Parks
- Proposed Parks
- Open Space / Greenway
- McHenry County Prairie Trail
- Exisiting Bike Path
- --- Proposed Bike Path
- Existing Sidewalk
- --- Proposed Sidewalk
- --- Proposed City of McHenry Path
- 1/4 Mile Walking Distance
- 1 1/2 Mile Walking Distance
- S Existing School
- L Existing Library
- Johnsburg Municipal Boundary
- Study Area Boundary



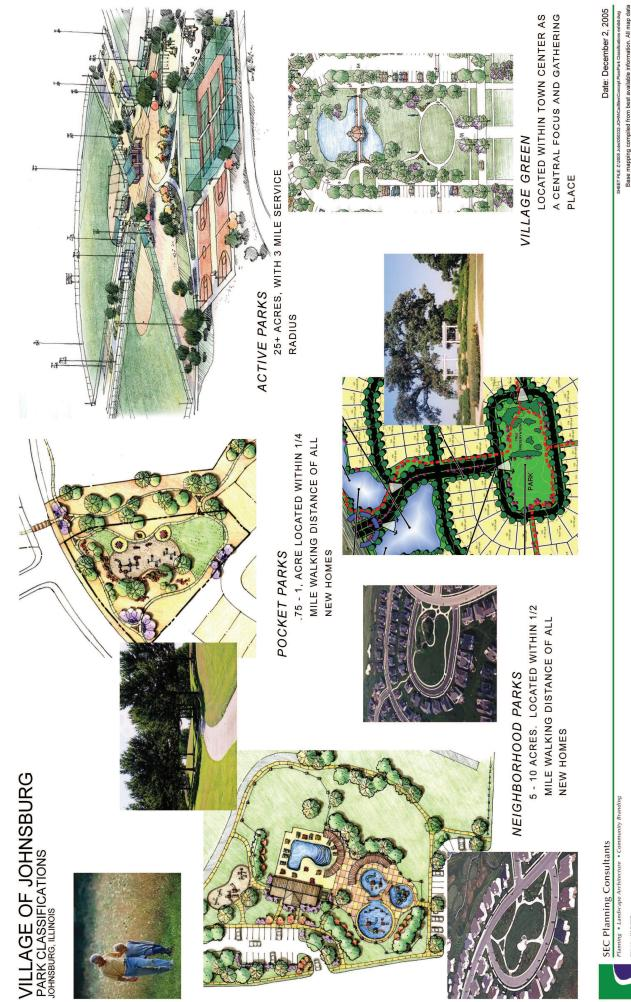
Scale: Not to scale

Date: December 2, 2005

SEC Planning Consultants Planning • Landscape Architecture • Community Branding TEXAS • LUINCIS (CONSULTOR • FOR SUBJECTION WOMENTED CONTROL OF SUBJECTION WOMENTED CONTROL OF SUBJECTION WOMENTED CONTROL OF SUBJECT OF SUBJECT

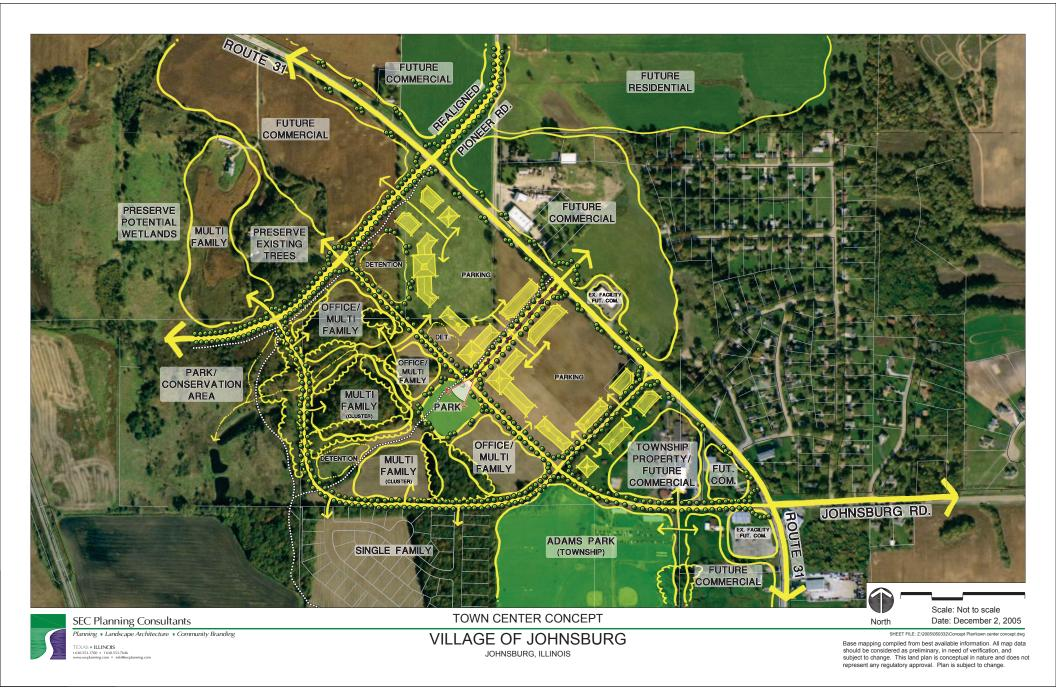
SHET FILE: 2:2005.bdst/ob #Cadles/dawing name.dwg Base mapping compiled from best available information. All map data should be considered as preliminary, in need of verification, and subject to change. This land plan is conceptual in nature and does not represent any regulatory approval. Plan is subject to change.

North



Base mapping compiled from best available information. All map data should be considered as perliminary, in need of virtuality and subject to change. This land plan is conceptual in nature and does no subject to change.

TEXAS • ILLINOIS



VILLAGE OF JOHNSBURG GATEWAY OVERLAY STUDY

JOHNSBURG, ILLINOIS		
LEGEND		
Land Use	Acres	Percent
Town Center	107.27	4.3
Commercial	263.91	10.5
Transit Oriented Development	123.19	4.9
Business Park	17.18	0.7
Multi-Family Residential	245.78	9.8
Single Family Residential	806.15	32.1
Single Family Estate	844.85	33.7
Park	91.92	3.9
Open Space	-	-
 Johnsburg Municipal Boundary 	-	-
Study Area Boundary	-	-
TOTAL STUDY AREA	2506.22 ac.	100.0

THOUROUGHFARE SYSTEM

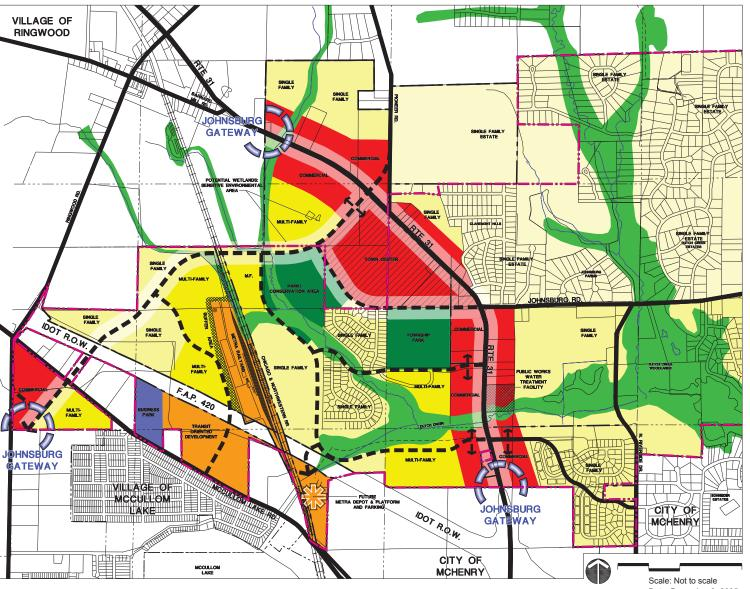


- Existing Arterial
- Existing Primary Collector
- Proposed Primary Collector
- Proposed Secondary Collector

HH Railroad



SEC Planning Consultants
Planning • Landscape Architecture • Community Branding
TEXX6 • ILLINOS
TEXX6 • ILLINOS



North Date: December 2, 2005

SHET FILE 2:2005.500.VD #Catfleiddrawing name.dwg Base mapping compiled from best available information. All map data should be considered as preliminary, in need of verification, and subject to change. This land plan is conceptual in nature and does not represent any regulatory approval. Plan is subject to change.

